

iNWS & NWSChat





Rhett Milne – NWS Reno

weather.gov

NOAA National Weather Service



🔹 🌖 🗷 🛣 http://inws.wrh.noaa.gov/

Customize Links 🕒 Free Hotmail 🕒 Windows Marketplace 📄 Windows Media 📄 Windows

me My Alerts News FAO About

iNWS - Interactive NWS

National Weather Service Mobile Decision Support Services (MDSS)

INWS MOBILE ALERTING

Receive customized text message and e-mail alerts for National Weather Service products that you care about.



Welcome.

InteractiveNWS (iNWS) is the home of new mobile and desktop innovations of the National Weather Service. This application suite allows NWS partners to receive National Weather Service products in new and innovative ways, such as text messaging and mobile-enabled webpages. iNWS strives to fulfill our mission of protecting life and property by using new technology to reach out to our customers.

Recent News.

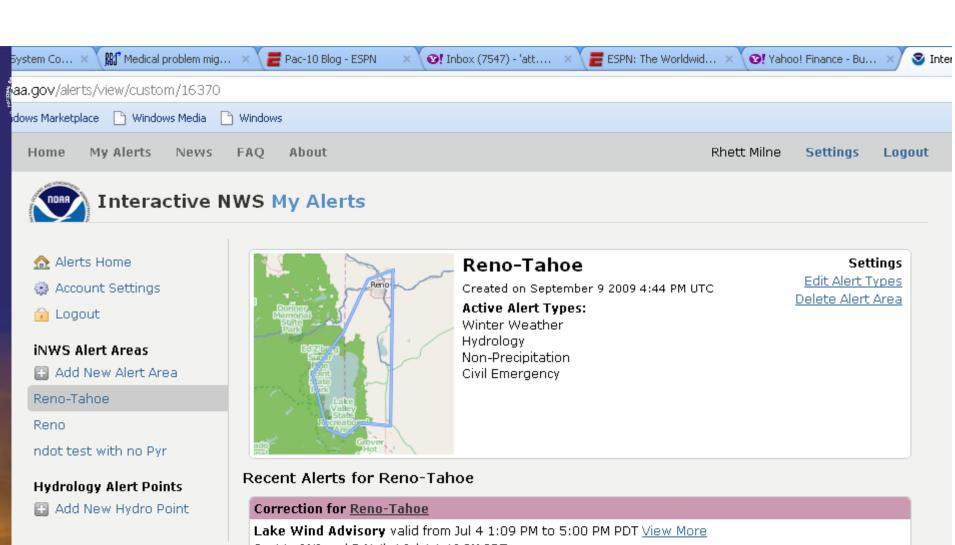
Text Message Alerts Unlocked for All iNWS Users
New Version of the iNWS Web Page Released
All Advisories, Watches and Warnings Restored to
iNWS Text Message Alerts
iNWS Text Message Alerts Limited to Warning Products
Important Change to iNWS User Profiles

Login

Register

iNWS is an experimental service intended for NWS core partners, including emergency managers, community leaders and other government agencies only. You are encouraged to complete a <u>short survey</u> on iNWS. See the iNWS <u>Service Description Document</u> for more information.

← → C http://inws.wrh.noaa.gov/user/register	
Customize Links	
Home My Alerts News FAQ About	Login Register
Interactive NWS Registration	
User Information	PLEASE NOTE: iNWS is intended for members
First Name:	of community emergency planning and response management (i.e. emergency
Last Name:	managers, law enforcement, fire and emergency responsers, transportation and safety
Organization:	managers, public officials), Skywarn Net Control operators, government partners of NWS offices, and members of the
Job Title:	electronic media. Do not register if you do not fit this description.
City, State:	Please note the following federal policy and executive order issued about texting
Account Credentials	while driving <u>here</u> .
E-Mail:	We collect personal information such as your e-mail and cell phone number in order to validate your account and to
Confirm E-Mail:	provide you with customized alerts that you select. If you have concerns about how and
Password:	why we collect this data please read the <u>Privacy Policy</u> or <u>Contact Us</u> if you want more information.
Confirm Password:	See official NWS product description <u>here</u> .
By clicking 'Submit Registration Request' you are voluntarily prov information and agreeing to the <u>Terms of Service</u> and our <u>Privac</u>	
Your registration request will be reviewed and you will receive an emai of the approval or denial of your registration request within 1-2 bus	
Submit Registration Request	



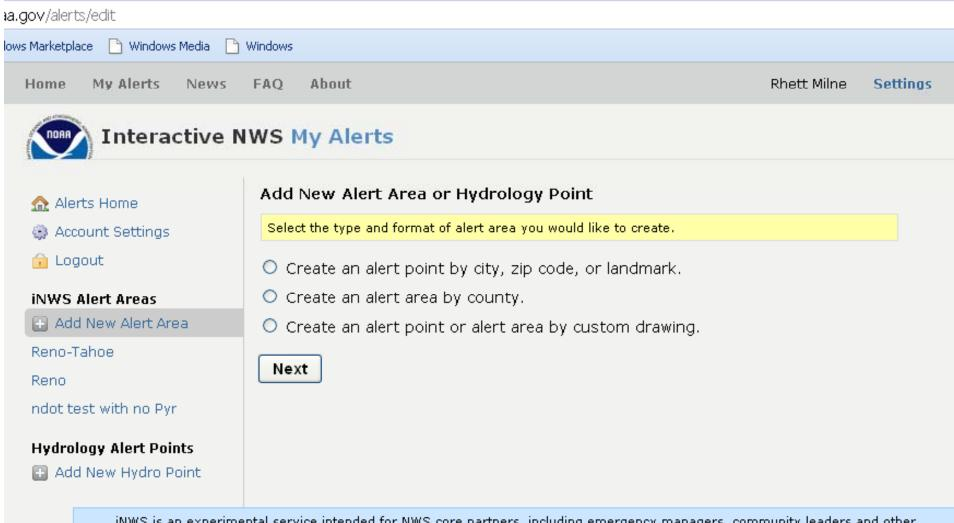
Sent to SMS and E-Mail at Jul 4 1:13 PM PDT

New event for Reno-Tahoe

Lake Wind Advisory valid from Jul 4 1:06 PM to 5:00 PM PDT View More

Sent to SMS and F-Mail at Jul 4 1:06 PM PDT





iNWS is an experimental service intended for NWS core partners, including emergency managers, community leaders and other government agencies only. You are encouraged to complete a <u>short survey</u> on iNWS. See the iNWS <u>Service Description Document</u> for more information.

Home My Alerts News FAQ About Rhett Milne Settings Log



Interactive NWS My Alerts



Account Settings

Cogout

INWS Alert Areas

Add New Alert Area

Reno-Tahoe

Reno

weather.gov

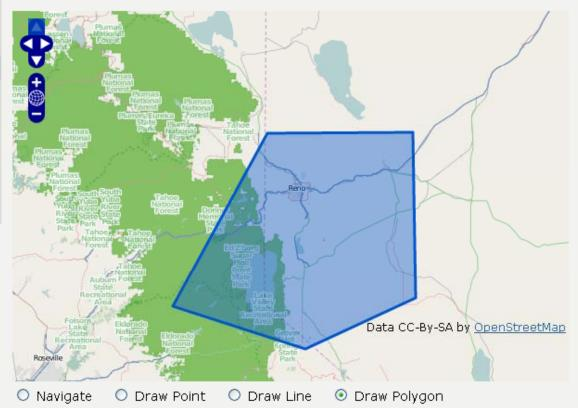
ndot test with no Pyr

Hydrology Alert Points

Add New Hydro Point

Create an alert point or alert area by custom drawing.

Using the map, draw a point, line or polygon over the area you wish to recieve alerts for.



For 'Draw Point' - Single click to draw a point.
For 'Draw Line' and 'Draw Polygon' - Single click to add points, double click to end drawing.

Next

Back

iNWS is an experimental service intended for NWS core partners, including emergency managers, community leaders and other government agencies only. You are encouraged to complete a <u>short survey</u> on iNWS. See the iNWS <u>Service Description Document</u> for more information.

To vernational weather Service

180_Coalition Alert Area Created!



Interactive NWS My Alerts



Account Settings

🔒 Logout

INWS Alert Areas

Add New Alert Area

Reno-Tahoe

Reno

ndot test with no Pyr

I80 Coalition

EM Example

Hydrology Alert Points

Add New Hydro Point

Truckee River at Vista (VISN2)



I80_Coalition

Created on October 27 2010 3:42 AM UTC

Active Alert Types:

Severe Weather Winter Weather Non-Precipitation Civil Emergency

Settings

Edit Alert Types
Delete Alert Area

Recent Alerts for I80_Coalition

No more alerts have been issued since May 3 2010.

iNWS is an experimental service intended for NWS core partners, including emergency managers, community leaders and other government agencies only. You are encouraged to complete a <u>short survey</u> on iNWS. See the iNWS <u>Service Description Document</u> for more information.

DOC - NOAA - National Weather Serivce - iNWS Version 4 - Switch to Mobile Version
Privacy Policy | Terms of Use | FOIA | Information Quality | Disclaimer | Glossary | Texting While Driving

Home My Alerts News	FAQ About		Rhett Milne	Settings		
Interactive	NWS My Alerts					
⚠ Alerts Home	Set Alert Area O	ptions				
Account Settings	Select which alerts you would like to recieve for your alert area and name your alert area. For examples of what products are in what categories see FAQ.					
🔒 Logout						
iNWS Alert Areas	To change locatio	n of alert area, delete and recreate a ne	w one.			
Add New Alert Area	Feature Name:	EM Example				
Reno-Tahoe	Alast Catalania	_				
Reno	Alert Categories:	Severe Weather Winter Weather				
ndot test with no Pyr		☐ Hydrology				
EM Example		✓ Fire Weather Marine Weather				
Hydrology Alert Points Add New Hydro Point		Coastal Hazards Tropical Weather Aviation Non-Precipitation Civil Emergency Other				
	Update Alert Are	a				

s.wrh.noaa.gov/use	er/settings						
Windows Marketp	olace 🕒 Windows Media 🕒 Wind	dows					
Home	My Alerts News FA	Q About			Rhett Milne	Settings	Log
NORR	Interactive NW	S Alert Setting	s				
1	ž						
🔬 Ale	erts Home	Email:					
⇔ Ac	count Settings						
🙃 Lo	ogout	Cell Phone Number:					
	Alert Areas dd New Alert Area		We support the following cell AT&T/Cingular, Sprint/Nextel/Bo One/Dobson, Virgin Mobile US,	ost, T-Mobile, V	erizon, Alltel, U.		
Reno-	-Tahoe	Password:	Change Password				
Reno			✓ Send alerts to email?				
ndot t	test with no Pyr		✓ Send alerts to phone as te	xt message?			
EM Ex	kample		Submit				
Hydro	ology Alert Points						
⊕ Ad	dd New Hydro Point						
			No longer want to use iNWS?				
			Remove My Account				
	iNWS is an experimental government agencies only.	service intended for NWS You are encouraged to co	core partners, including emergend mplete a <u>short survey</u> on iNWS. Se more information.	cy managers, com se the iNWS <u>Servi</u>	munity leaders a ce Description Do	ind other ocument for	

Rhett Milne Setti Home My Alerts News FAQ About



Interactive NWS Alert Information



Alerts Home





INWS Alert Areas

Add New Alert Area

Reno-Tahoe

Reno

indot test with no Pyri

I80_Coalition

EM Example

Hydrology Alert Points

Add New Hydro Point

Truckee River at Vista (VISN2)

New Event for ndot test with no Pyr

High Wind Warning valid from Oct 24 8:00 AM to 11:00 PM PDT

Sent to SMS and E-Mail at Oct 23 10:48 AM PDT





NVZ004-241200-

/O.NEW.KREV.HW.W.0005.101024T1500Z-101025T0600Z/ WESTERN NEVADA BASIN AND RANGE INCLUDING PYRAMID LAKE-INCLUDING THE CITIES OF ... FERNLEY ... FALLON ... LOVELOCK ... SILVER SPRINGS

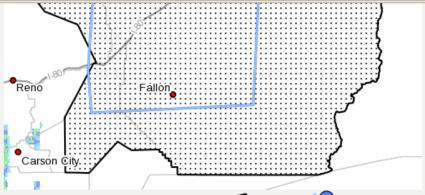
1047 AM PDT SAT OCT 23 2010

...HIGH WIND WARNING IN EFFECT FROM 8 AM TO 11 PM PDT SUNDAY...

THE NATIONAL WEATHER SERVICE IN RENO HAS ISSUED A HIGH WIND MADNING MHICH IS IN FFFFCT FOOM 8 AM TO 11 DM DOT SIMDAY



Truckee River at Vista (VISN2)



Radar Time: Oct 24 2010 8:00 AM PDT



NVZ004-241200/O.NEW.KREV.HW.W.0005.101024T1500Z-101025T0600Z/
WESTERN NEVADA BASIN AND RANGE INCLUDING PYRAMID LAKEINCLUDING THE CITIES OF...FERNLEY...FALLON...LOVELOCK...
SILVER SPRINGS
1047 AM PDT SAT OCT 23 2010

...HIGH WIND WARNING IN EFFECT FROM 8 AM TO 11 PM PDT SUNDAY...

THE NATIONAL WEATHER SERVICE IN RENO HAS ISSUED A HIGH WIND WARNING...WHICH IS IN EFFECT FROM 8 AM TO 11 PM PDT SUNDAY.

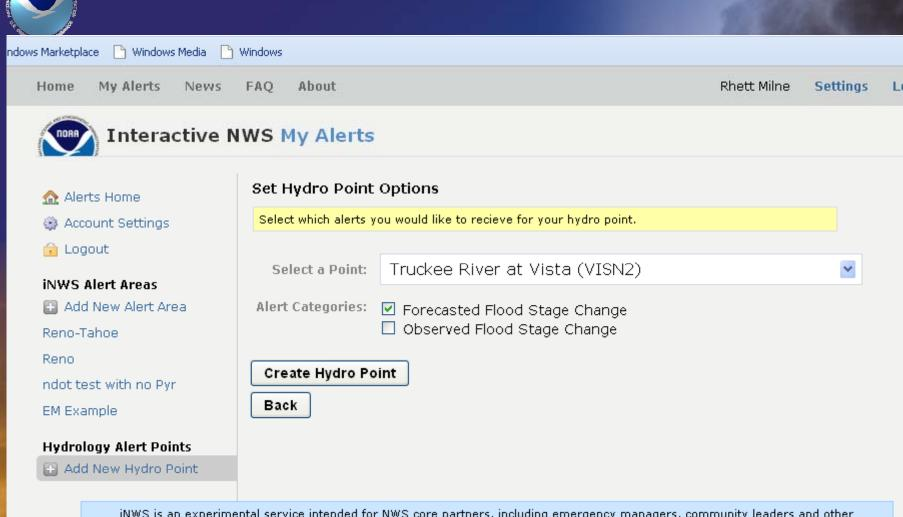
- * TIMING: STRONG WINDS WILL AFFECT CHURCHILL AND PERSHING COUNTIES SUNDAY MORNING THROUGH SUNDAY EVENING.
- * WINDS: SOUTHWEST TO WEST WINDS OF 20 TO 35 MPH WITH GUSTS 50 TO 60 MPH WILL OCCUR. WINDS GUSTS UP TO 70 MPH MAY OCCUR IN WIND PRONE AREAS.
- * IMPACTS: STRONG WINDS WILL IMPACT TRAVEL ALONG HIGHWAYS 50...95
 AND INTERSTATE 80. WINDS MAY DAMAGE TREES...FENCES AND CREATE AREAS
 OF BLOWING DUST WITH VISIBILITY BELOW 3 MILES AT TIMES. LOOSE
 OUTDOOR OBJECTS SUCH AS PATIO FURNITURE SHOULD BE SECURED OR
 BROUGHT INDOORS.

PRECAUTIONARY/PREPAREDNESS ACTIONS...

DAMAGE TO TREES...POWER LINES AND PROPERTY IS LIKELY WITH WINDS OF THIS MAGNITUDE. DRIVING WILL BECOME HAZARDOUS FOR HIGH PROFILE VEHICLES. USE EXTRA CAUTION AND REMAIN ALERT FOR SUDDEN GUSTS OR CROSS WINDS.

6.6

iNWS is an experimental service intended for NWS core partners, including emergency managers, community leaders and other government agencies only. You are encouraged to complete a <u>short survey</u> on iNWS. See the iNWS <u>Service Description Document</u> for more information.



iNWS is an experimental service intended for NWS core partners, including emergency managers, community leaders and other government agencies only. You are encouraged to complete a <u>short survey</u> on iNWS. See the iNWS <u>Service Description Document</u> for more information.



VISN2 Hydro Point Created!



Interactive NWS My Alerts

- Alerts Home
- Account Settings
- 🔒 Logout

INWS Alert Areas

Add New Alert Area

Reno-Tahoe

Reno

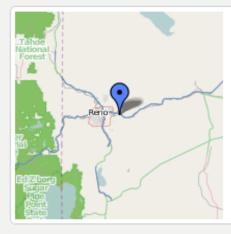
ndot test with no Pyr

EM Example

Hydrology Alert Points

Add New Hydro Point

Truckee River at Vista (VISN2)



VISN2

Truckee River at Vista
Created on July 7 2010 4:09 PM UTC

Active Alert Types:

Forecast Flood Stage Change

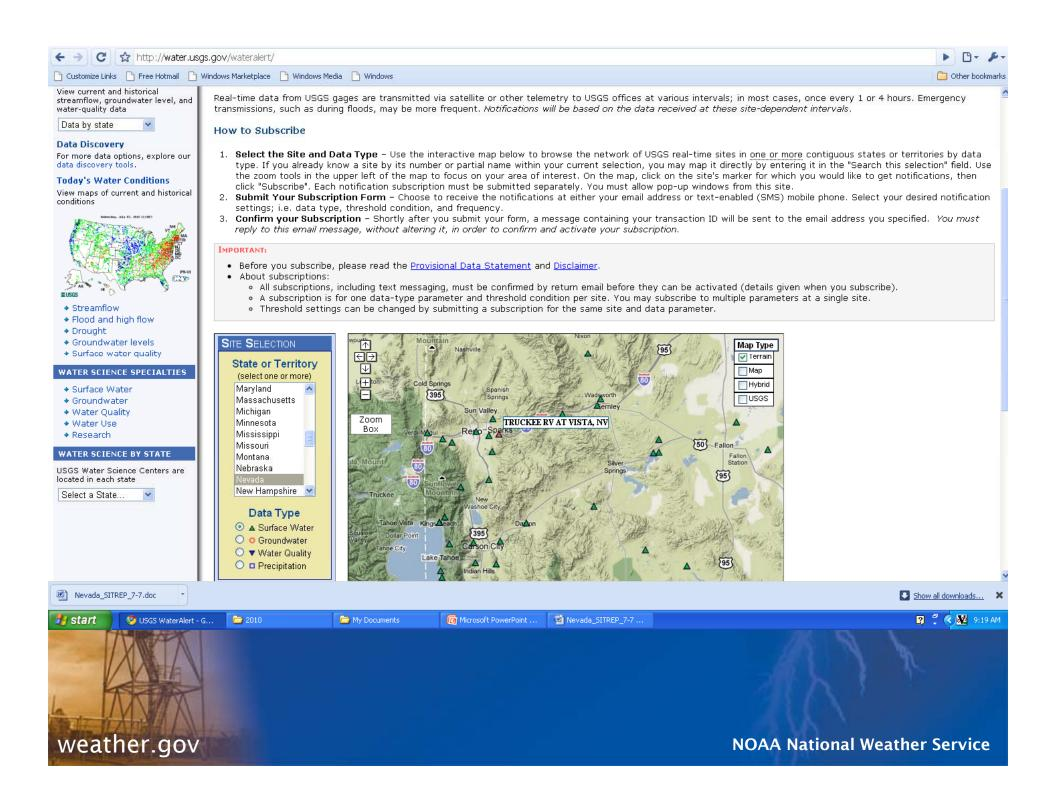
Settings

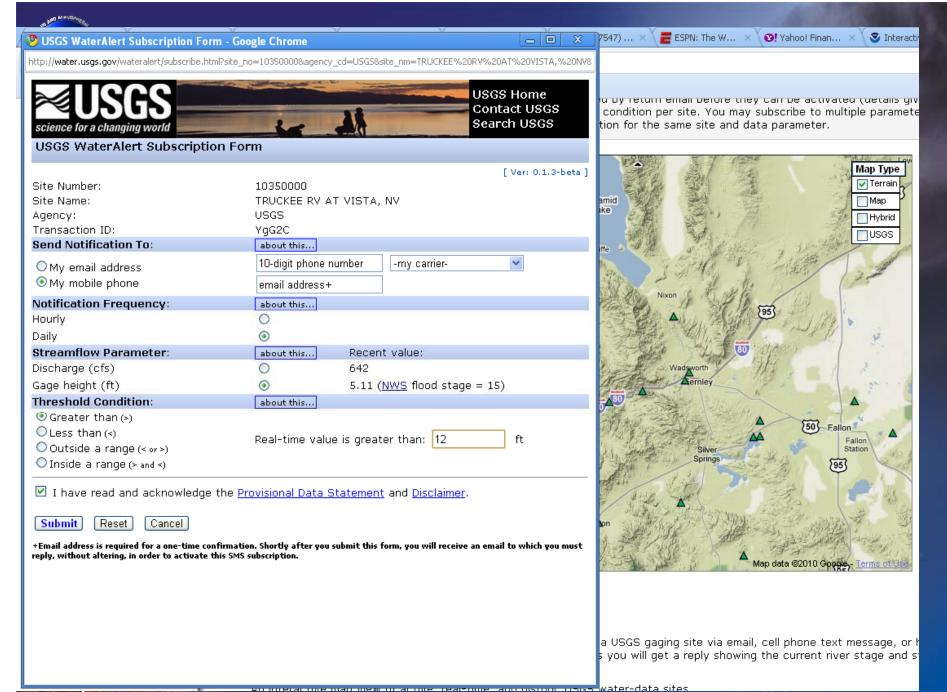
Edit Alert Types
Delete Alert Area

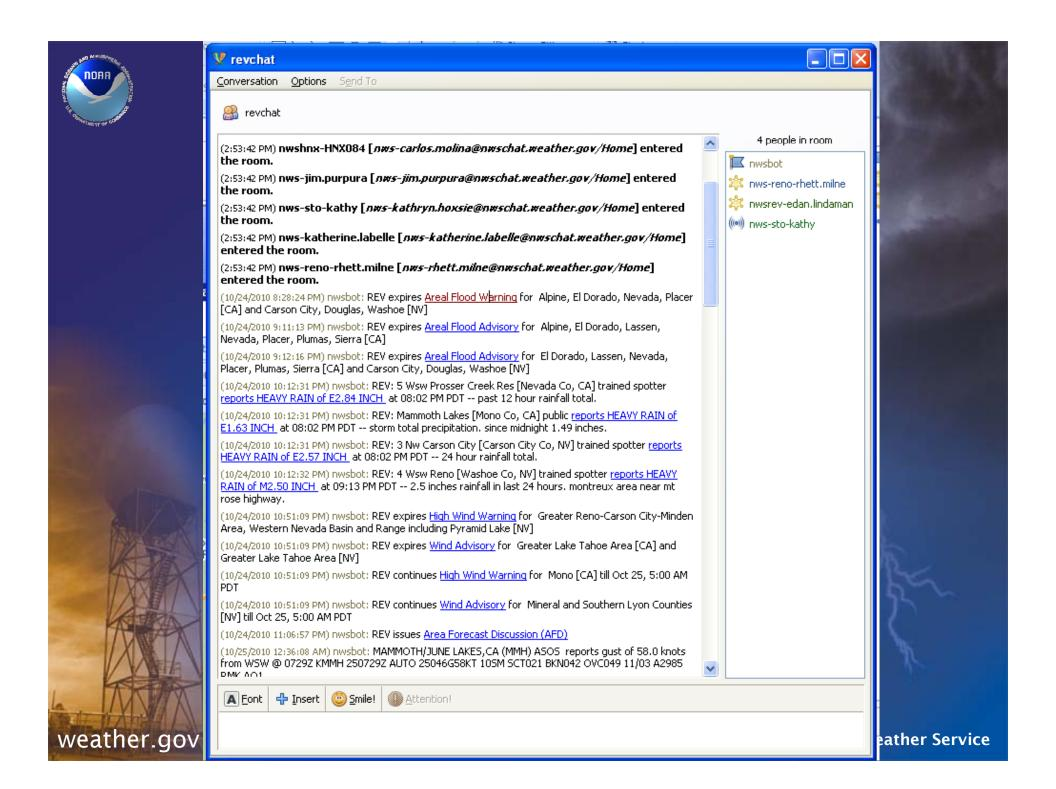
Recent Alerts for Truckee River at Vista

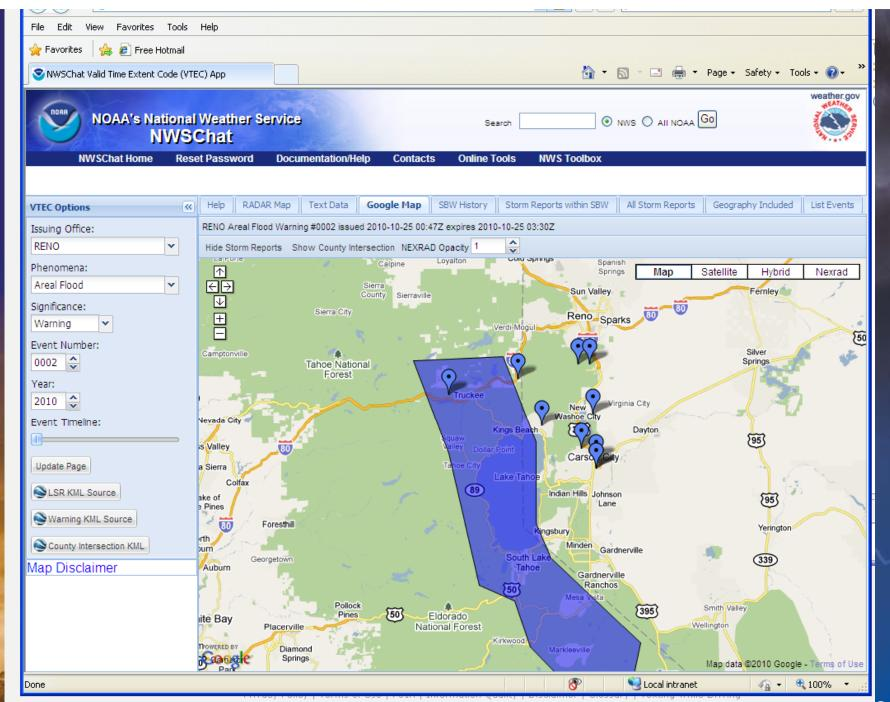
No more alerts have been issued since May 3 2010.

iNWS is an experimental service intended for NWS core partners, including emergency managers, community leaders and other government agencies only. You are encouraged to complete a <u>short survey</u> on iNWS. See the iNWS <u>Service Description Document</u> for more information.









Help

RADAR Map

GRADUALLY RECEDING.

Text Data

Search

List Events

NWSChat Home Reset Password << VTEC Options RENO Areal Flood Warning #0002 issued 2010-10-25 00:47Z expires 2010-10-25 03:30Z Issuing Office: RENO Phenomena: Areal Flood Significance: Warning Event Number: 0002 💠 Year: 2010 🔷 Event Timeline: Update Page LSR KML Source Warning KML Source County Intersection KML

Online Tools NWS Toolbox Documentation/Help Contacts

SBW History

Storm Reports within SBW

All Storm Reports

Geography Included

Google Map

Update 1 Issuance Print Text 000 WGUS85 KREV 250328 FLSREV FLOOD STATEMENT NATIONAL WEATHER SERVICE RENO NV 828 PM PDT SUN OCT 24 2010 CAC003-017-057-061-NVC005-031-510-250335-/O.EXP.KREV.FA.W.0002.000000T0000Z-101025T0330Z/ /00000.0.UU.00000T0000Z.00000T0000Z.00000T0000Z.00/ NEVADA CA-PLACER CA-ALPINE CA-EL DORADO CA-WASHOE NV-DOUGLAS NV-CARSON CITY NV-828 PM PDT SUN OCT 24 2010 ...THE FLOOD WARNING WILL EXPIRE AT 830 PM PDT FOR URBAN AREAS AND SMALL STREAMS IN EXTREME WEST CENTRAL CARSON CITY...EXTREME NORTHWESTERN DOUGLAS...EXTREME SOUTHWESTERN WASHOE...NORTHEASTERN EL DORADO...ALPINE...NORTHEASTERN PLACER AND NORTHEASTERN NEVADA COUNTIES... AT 820 PM PDT HEAVY RAIN WAS CHANGING TO SCATTERED SHOWERS AND WILL BRING AN END TO THE FLOODING OF SMALL CREEKS AND STREAMS. SEVERAL

CREEKS AND STREAMS REMAIN NEAR BANKFULL IN WESTERN NEVADA AND EASTERN CALIFORNIA AND WILL DO SO FOR THE NEXT FEW HOURS BEFORE

Map Disclaimer

